

Figure A – Locality Plan




Figure B – Existing Gosford LEP 2014 Floor Space Ratio



Figure C – Existing Gosford LEP 2014 Height of Buildings



Figure D – Existing Gosford LEP 2014 Zoning




Figure E – Existing Gosford LEP 2014 Lot Size Map

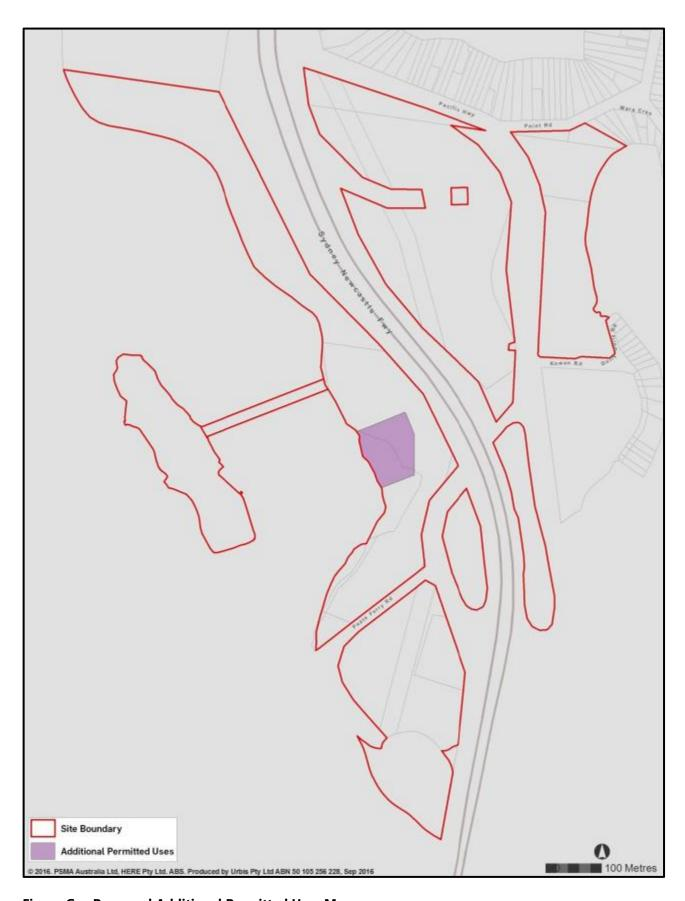


Figure G - Proposed Additional Permitted Uses Map

(development for the purposes of *Boat Building and Repair Facilities; Boat Launching Ramps; Boat Sheds; Car Parks; Charter and Tourism Boating Facilities; Marinas & Water Recreation Structures)* 

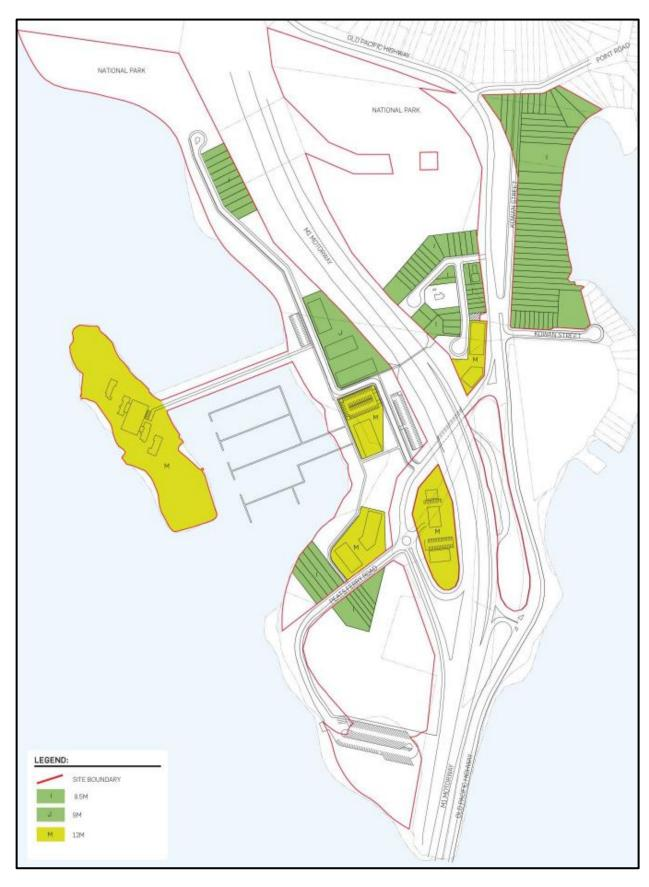


Figure H – Proposed Height of Buildings Map

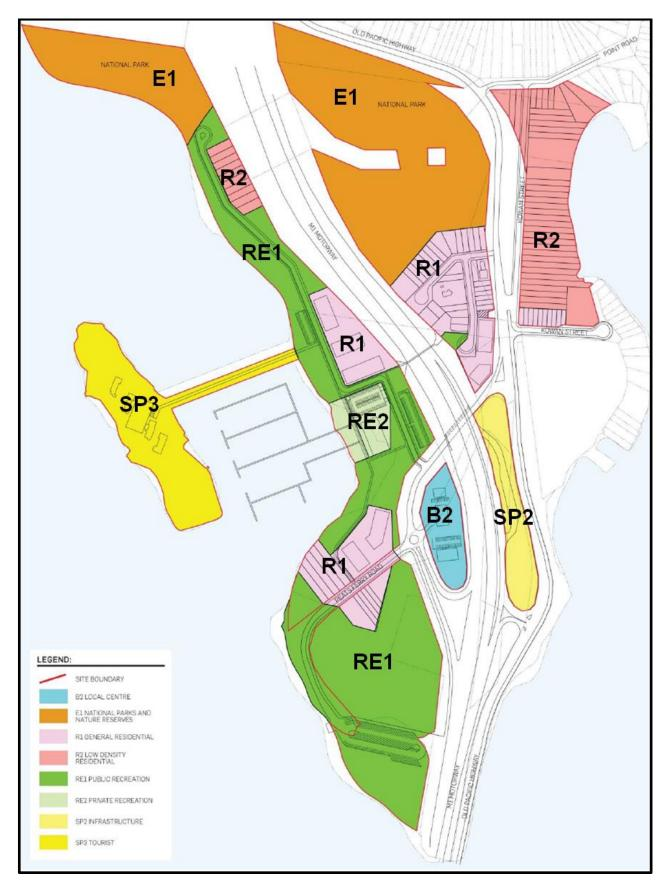


Figure I – Proposed Land Zoning Map

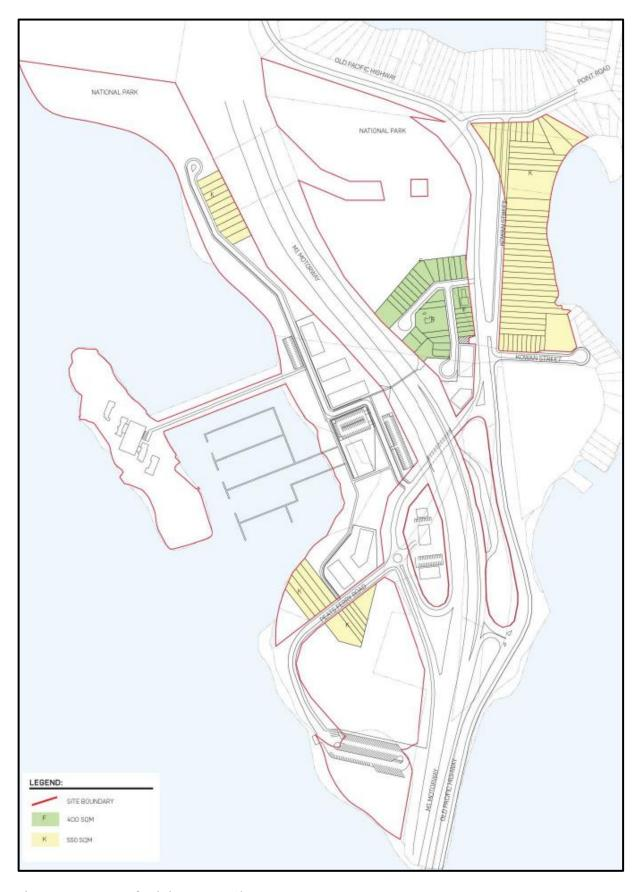


Figure J – Proposed Minimum Lot Size Map